



## Helsinki Finland

#### **About**

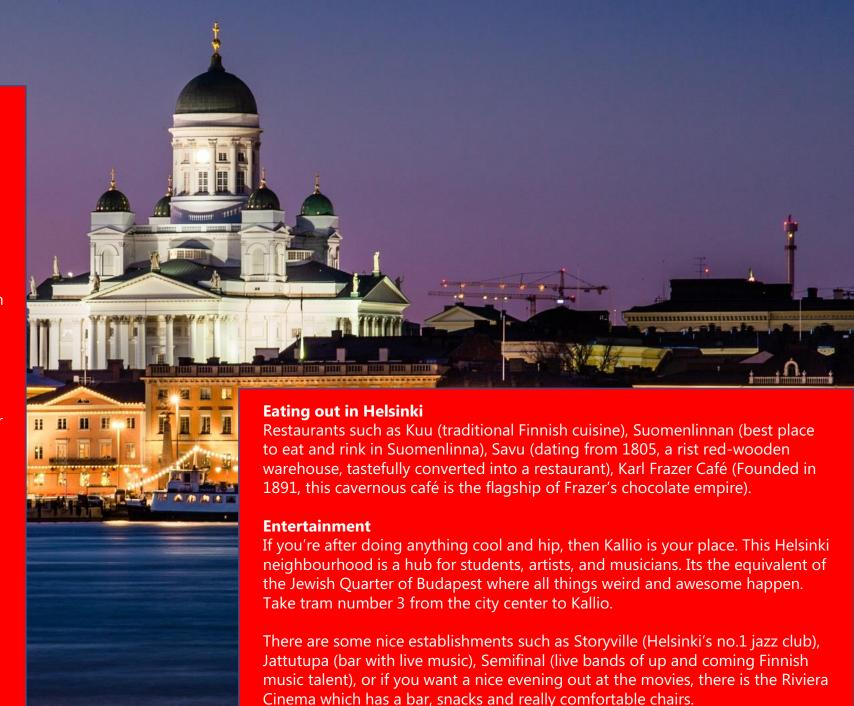
Helsinki, the largest city in Finland, is a vibrant seaside city of beautiful islands and great green urban areas. The Helsinki Archipelago consists of over 300 mesmerizing islands, many with public transit boat access.

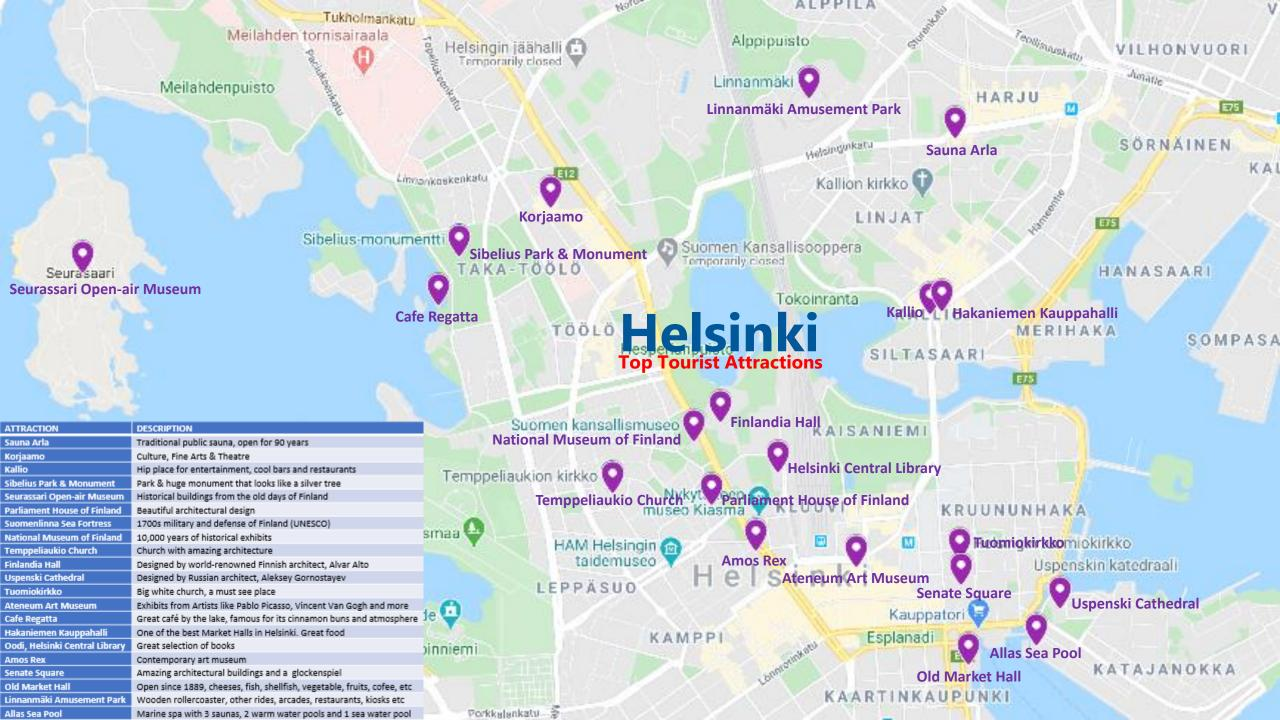
The old fortress island of Suomenlinna (UNESCO World Heritage Site) are only 15 minutes by boat from the city. There are more than 10 museums and art galleries, some 15 restaurants and cafés, a sheltered swimming bay, a summer theatre and more. You can get to the island from the main market square on a ferry that's part of the city's transport network (HSL), so you don't need to buy an extra ticket if you already have a HSL pass.

Lonna, Vallisaari and Kuninkaansaari islands are interesting too. The JT-Line kiosk for a hop-on hop-off ticket will transport you to these. Lonna is a tiny island for people with big appetites; its restaurant is a great place to try traditional archipelago dishes. There's a woodburning public sauna, a great example of modern Finnish wooden architecture. Vallisaari has a lot of nature and history to see by walking the 3-km Alexander Tour (named after Russia's Czar Alexander II). Walk across to adjoining Kuninkaansaari for another 2.5-km circular route. The islands are a little hilly, so pack a good pair of shoes.

The public transportation system is one of the world's best, with that one metro line - and it is also easy to walk and bike everywhere.

The best parts of the city are its beaches, forests, verdant streets and small ponds.









#### **Attractions**

#### **Forum Marinum Maritime Centre**

The museum has a considerable collection of old vessels: two tall sail ships, four naval ships and several smaller vessels, ranging from a steam harbour tugboat to a police boat. The ships are open during the summer months only, while the exhibitions are open throughout the year.

#### Luostarinmäen Käsityöläismuseo (Crafts Museum)

This open air museum offers guided tours where you will get to know the urban milieu from 200 years ago. During the tour you will hear many fascinating stories about the everyday life of the inhabitants of Luostarinmäki, their handicrafts, type of food they ate and how they managed before electricity.

# Turku Finland

#### **About**

Turku is Finland's oldest city and was once its capital long before Helsinki, dating back to the 12<sup>th</sup> century. The city is divided in two by the River Aura, which on one side you will find a medieval cathedral and several lively boat bars and on the other side, a castle and dozens of restaurants.

Along the river front, you can walk through medieval cobblestone streets or just relax on the riverbank with the locals who congregate here to eat, drink and listen to music.

Moored in the river are old sailing ships and you can take a cruise out to the archipelago or to nearby Naantali. The archipelago comprises of some 20,000m islands. Cruises sail daily from Turku Harbour across the Baltic to Sweden. In the summer the city overflows with events and festivals: tango, middle age, music, theatre, art, design and much more.

This historical city prides itself on its food scene. Most of the best restaurants are located on the riverfront, but the most highly rated, Kaskis, is a short walk away up one of the city's seven small hills, however due to its popularity, it's worth booking well ahead.

Night 8



Ruissalo Camping is located in a cosy area by the sea in a perfect natural setting. The Island of Ruissalo is known for its lush groves, Ruissalo Spa, the Ruisrock music festival, the pea soup at Honkapirtti café and the Botanical Gardens. The scenery with its shoreline cliffs and sandy beaches provides plenty to see.

This well-equipped camping site has a leisure pool, indoor pool,, picnic lawn, popular beach volleyball and basketball courts, miniature golf, café-restaurant and a nice sandy beach by the sea where you can enjoy watersports such as windsurfing, water-skiing, snorkelling or enjoy swimming. You can also enjoy the sauna, one of Finland's favourite pastimes.

Turku city centre is around 10km. The camp has good connectivity by the No. 8 public bus connections to Turku market square every 30 minutes.

Completed in 1896, it's the second oldest market hall in |Finland and offers a delightful atmosphere reminiscent of times gone by. The old and new meet in perfect harmony in the corridors that have existed for more than a hundred years. The Market Hall, which extends the length of an entire block, was designed by architect Gustaf Nyström. You'll find traditional meat and fish counters, delicatessen and specialty shops, bakers, bread, milk and cheese shops as well as restaurants and cafes. A great place to stock up some excellent fresh provisions before making your way back to your camper.

#### **Turku Castle**

The Main Castle's church has a great collection of medieval wooden religious statues. The King's State Room was Finland's most important secular room from the early 14th century to the mid-16th century. Nearly all of Sweden's medieval kings have stayed in this room. The King's and Queen's Halls date from the 1550s. The Bailey has a permanent exhibition in the Bailey focuses on everyday life in the castle, its festivities, court and staff. Full tour guide is offered by the castle.

1000	STATE OF THE PARTY OF	1000	
Motorhome Camp		€40 (per Night)	
Open	All Year	Pool	X
Pets	Yes	Café	Yes
Electric	Yes	Laundry	Yes
Gas	Bottled	Dishwash	Yes
TV	Yes	Store	Yes
WiFi	Free	Golf	X
BBQ	Χ	Trails	X
Toilets	Yes	Fishing	Nearby
Showers	Yes	Storage	X
Disabled Facilities		Showers, Toilets	

# Tampere Finland

#### **About**

Located on a scenic spot on a narrow isthmus between two great lakes, Näsijärvi and Pyhäjärvi, this city has a casual and friendly atmosphere.

Tammerkoski rapids flow through the city centre, forming the backdrop for heritage industrial buildings, nowadays serving as idyllic restaurants, museums and even a cinema. Just a stone's throw away from the city centre you can walk up the Pyynikki ridge, the biggest gravel ridge formed by ice age in the world.

Pyynikki offers fantastic views over the two lakes as well as the beautiful housing area of Pispala with colourful wooden houses.

Enjoy the surrounding waters on peaceful rowboat trips or lake cruises, and don't miss a visit to one of the public saunas by the lakeside!

Tampere is also known as the "theatre capital" of Finland and there is always a wide variety of festivals and concerts on offer. Some of Tampere's quirky museums are unique in the world, they have a Lenin museum.

The most local flavour of Tampere though, the "black sausage", can be found at any open air market in the city during summertime, as well as at the atmospheric Tampere Market Hall.



#### **Attractions**

**Tampereen Tuomiokirkko (Tampere Cathedral)** 

The most notable church in Tampere is undoubtedly the cathedral, constructed in the district of Jussinkylä between 1902 and 1907. The grey granite church decked with a red brick roof was constructed based on architect Lars Sonck's drawings and it was decorated by painters Hugo Simberg and Magnus Enckell.

#### **Lenin Museum**

The story of the museum began in 1944 when the USSR-Finland Society was founded to maintain friendly relations between the countries

D

Night 9

### Härmälä Camping Tampere

Tampere, Finland

## **Nearby Places of Interest**

#### Saunas

Rajaportti sauna in Pispala, built in 1906, is the oldest public sauna in Finland and is still in use. A visit will take you on a time travel to the Finnish sauna culture. With over 20 public saunas in the Tampere region, its truly the sauna Capital. The only problem for sauna enthusiasts is picking your favourite one. You can choose from the soft heat of the oldest public sauna in Finland, or the atmospheric warmth of the country's newest public sauna.

#### **Amusement Park**

Särkänniemi amusement park, situated not far from the city centre by the northern lake Näsijärvi, caters to thrill seekers as well as families with kids. Smaller children enjoy the Angry Birds Park and the idyllic miniature town of Doghill. The Planetarium and Aquarium are open all year round. Be sure to check the scenery and the high class cuisine at the park's observation tower Näsinneula, the second tallest of its kind in the Nordic countries.

Tampere camping site is located by Lake Pyhäjärvi is located close to Tampere city centre (4km). Good connections to the centre of Tampere, the bus stop is only 100m from the camping site.

Within the camping territory you will find a restaurantpizzeria, a grocery kiosk, waterside saunas, beach, miniature golf and various equipment for different activities.

On the camping shore (on the beach zone) there are two saunas with electric stoves. There is also a private sauna for up to 10 persons and another sauna for 6. There are two dressing rooms, shower room and steam room. There is a terrace with a table and benches. A gas grill can be used free of charge during the sauna booking hours. From the sauna you can come out right onto the beach and have a swim.

In addition to the Särkänniemi Amusement park, the attractions in Tampere include plenty of events, museums, exhibitions, summer theatres and cruises.



# Oulu Finland

#### **About**

Oulu city is located on the shores of the Bay of Bothnia. When strolling the city, you will begin realise how important role nature and outdoor activities play in Oulu. You will find beautiful parks all around, ski tracks are well maintained in the winter-time with nature's archipelago of the Bothnian Bay is just around the corner.

A ferry runs between the city of Oulu and the sand dune island of Hailuoto in the summertime.

Oulu is very cyclist friendly, its cycleway network is the most extensive in Finland and everything in the centre is within walking distance. Rotuaari Promenade in downtown Oulu offers a wide variety of high-calibre cafés, restaurants, department stores and boutiques.

With its long beaches and carefree beach days, Nallikari Beach is the best place to enjoy your summer holiday. After a relaxed day of playing in the water, all the entertainment of Oulu is just minutes away. In the winter you can take a white walk on the frozen sea - it is a real rarity nowadays.

If you are here in spring or autumn, you may want to visit Liminka Bay. These are the migratory seasons of birds, and you can hear the symphony of hundreds of thousands them.



#### **Attraction**

#### Koitelinkoski rapids

A beautiful place for nature lovers and easy to explore the area on foot, by following marked paths that wind along the mainland and across the islands. The rapids stretch around four kilometres from downtown Kiiminki and a quick 24-kilometre drive from Oulu.

#### **Turkansaari Open-air Museum & Kierikki Stone Age Centre**

Over 40 buildings complete with artefacts, gibing you and insight into rural culture in Northern Ostrobothnia and the region's typical livelihoods. The open-air museum's traditions include lighting a tar pit at Midsummer. At Kierikki Stone Age Centre, you can travel back in time and experience and see what daily life was like on the banks of the River Ii thousands of years ago in the Stone Age.



Nallikari boasts one of the best all-year round campsites in Finland. Nallikari is easy to access even by a larger camper van or caravan and all main roads have directions to the Holiday Village and its just a stone's throw away from the centre of Oulu.

Laying right by Nallikara is a beautiful sandy beach, on the shores of the Bothnian Bay. The site has modern buildings, sauna and conference room facilities and a café. Guests can enjoy a free sauna 2-3 times a week.

During summer, Nallikari offers a wide variety of activities for both the active and relaxed visitor. From water sports to fat biking and mini-golf to amusement park, there are fun activities for the whole family to enjoy.

Activities include fat biking, canoeing, kayaking, paddleboards, fishing, spa, horse and pony riding and mini golf.

## **Nearby Places of Interest**

#### **Tietomaa Science Centre**

Finland's first science centre Tietomaa offers fun and excitement for visitors of all ages. The changing theme exhibitions consist of over 150 exhibits. In Tietomaa's amazing super screen theatre you will see fascinating documentary films in digital 3D format. The screen is enormous, its the second largest in Finland.

#### **Rokua Geopark**

This is the northernmost geopark of the world, is a unique combination of geology, nature and culture. The characteristic features of the area are the landforms shaped by the Ice Age. The Geopark is part of the Global Geoparks Network, a UNESCOsupported group of unique geological territories.



## Rovaniemi Lapland, Finland

#### **About**

Rovaniemi is the capital of Lapland, an urban city surrounded by arctic nature, where Lappish culture and a wide range of activities meet.

Its also a great place to witness the North Lights from August until April. Also known as Aurora Borealis, this incredible natural, spellbinding phenomena is visible in Rovaniemi for around 150 nights a year, commencing August and ending in April. Great viewing places without artificial light for viewing are The Arctic Garden behind the Arktikum museum (a 10-minute walk away from city centre), and the top of Ounasvaara fell (a 45-minute walk).

The Arctic Circle is a circle of latitude that runs north of the Equator. It marks the southernmost latitude where the sun can stay continuously below or above the horizon for 24 hrs - these phenomena are known as the Midnight Sun in the summer and the Polar Night ("Kaamos") in the winter.

Lappish cuisine is simple and rugged, made from fresh seasonal ingredients. In Rovaniemi, Lappish food tastes equally delicious in a fine dining setting as well as by a campfire in the wilderness.



#### **Attraction**

#### **Santa Park**

It is understood, Rovaniemi is the only place in the world where you can cross the Arctic Circle underground. In SantaPark, Santa's home grotto, the Arctic can be entered 50 metres below the surface of the earth – now there's something you don't do every day! Yes, certificates that prove the unique event actually took place are available. Santa welcomes you to join him and his merry elves on an unforgettable journey to the heart of Christmas, an indoor Christmas theme park, voted the top Christmas destination in the world. Operational all year round.

Ν



Ounakoski Camping is located in Rovaniemi, the capital of Lapland. Only 8km to the north you will find the Arctic Circle with the office and workshop of Santa Claus.

The campsite is located on the banks of the River Kemijoki, less than a couple of km from the City of Rovaneimi, located on the other side of the river.

The campsite has all of the basic amenities required to ensure a joyful say with beautiful scenery and close by to the city's attractions.

The camp has a Kiosk as well as a Cafeteria with a sun terrace, which serves coffee and other beverages, sandwiches.

cakes, small pizza and hamburgers. You can also buy fresh bread and rolls) as well as other food items. The kiosk opens daily at 7.15am.

#### **Rovaniemi and Santa Claus**

Rovaniemi is the Official Hometown of Santa Claus, and the city's most famous resident can be visited every day of the year in Santa Claus Village right on the Arctic Circle. His original home lies in the mysterious Korvatunturi ("Ear Fell") in Finnish Lapland. Since the exact location is a secret only known to a chosen few, he decided to establish an office in Rovaniemi, the capital of Lapland, in 1985. Rovaniemi received the status of the Official Hometown of Santa Claus in 2010.

As the most famous person on the planet, Santa Claus recognises his global influence and the responsibility that comes with it.— I'm an ambassador of good will, love and peace, and wish nothing but happiness to the people of the world, he says without a hint of hesitation in his voice.— I sincerely hope as many people as possible have the chance to come visit me in Rovaniemi—nothing makes me happier, he wishes merrily.



# Hossa National Park Suomussalmi, Finland

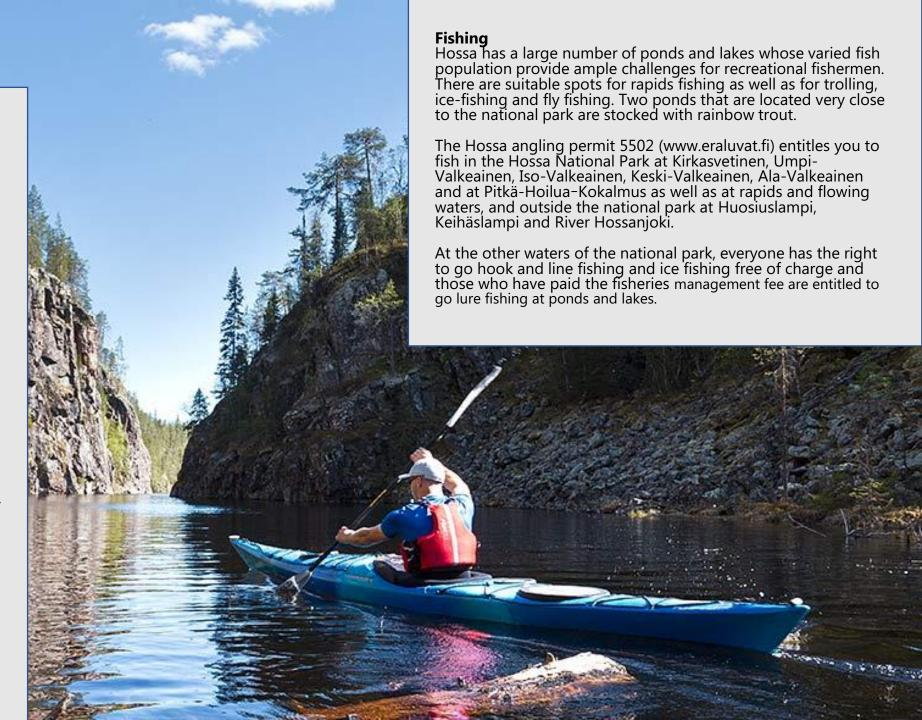
#### **About**

Hossa National Park is an old Sámi hunting ground. The rock paintings at Värikallio Cliffs (largest prehistoric paintings in Finland) are at least 3,500 years old. The oldest dwellings found in Hossa National Park are almost 10,000 years old.

For hikers, there are around 90km of trails in the national park. The trails, most of which are easy to walk on, run through the handsome esker and lake scenery in Hossa. You can set off for a long hike by combining circle trails and by using the connecting trails.

Mountain bike trails are marked, which run through the most handsome esker and lake scenery in Hossa. By using alternative trails and local roads, bikers can tailor a suitable route for themselves. There are 4 markets trails.

For water lovers, there are 3 free-flowing bodies of water meet in the Hossa area: the rivers Somerjoki and Peranganjoki, and the Iikoski Rapids. From Hossa, the watercourses continue south via Lake Kiantajärvi to Lake Oulujärvi and then continue all the way to the Bothnian Bay. The rivers of Hossa are easy to canoe. Only the Lounatkoski Rapids must be bypassed by dragging the canoe.



Night 13



Hossa Camping is located on the eastern border of Finland, in the northern part of the municipality of Suomussalmi. Hossa visitor centre is located the premises of Hossa nature centre, on the edge of Hossa National Park. Signs direct visitors to the visitor centre from Highway 5 (E63). The visitor centres of Hossa offers all the necessary services required for a holiday close to nature. The drive between the national parks of Kylmäluoma and Hossa takes around thirty minutes.

The camp has all of the standard amenities you will require to ensure your stay is enjoyable.

For activities, you can rent fatbikes, canoes, kayaks, after all this is one of the best places in Finland for water sports. There are great fishing spots, diving opportunities, bear viewing, mountain biking, berry and mushroom picking, frisbeegolf and trekking.

Hossa visitor centre's café-restaurant is located in the premises of Hossa nature centre. During the summer season, lunch is offered on a daily basis, whilst lunches or dinners are also available at other times by arrangement. Basic food provisions can be purchased from the café-restaurant.

#### **About Hossa**

The easy to traverse ridges contain ample amounts of wild game and the clear waters are full of fish. For millennia, Hossa has held a special significance as an intersection for waterways and an area of wilderness. This is proven by, among other things, the 4 500-year-old paintings on display at Värikallio. The ridges and other attractions of Hossa are still admired by both Finnish and international visitors. The popular hiking area was appointed a national park in honour of the centenary of Finland.



#### **About**

When you take in the marvellous view over Lake Pielinen from the top of Ukko-Koli hill, it's easy to see why this spot has attracted so many Finnish artists, photographers and nature-lovers over the centuries. The spectacular scenery always instils a sense of serenity and wonder in anyone who visits. Koli's hills and lakes provide excellent settings for enjoyable outings and activities at any time of year.

The Koli peaks are the southernmost summit areas in Finland. From Akka-Koli Hill you can admire the lake scenery on both sides of the Koli hill ridge, where Vesivaara Hill, famous for its views, looms southernmost. Below the Akka-Koli lookout point you will find the Temple of Silence, a popular site for wedding ceremonies. There are also views from the Mäkrävaara, Paimenenvaara, Pieni-Koli, Jauholanvaara and Hirvivaara Hills that are worth the climb.

Koli National Park offers information, culture and other services in several different settings that are all worth experiencing. Koli Nature Centre Ukko, provides visitors with the national park's information services. It also houses changing exhibitions.



#### Attractions

#### **Tarhapuro Waterfall**

The waterfall is located in the middle of a lush herb-rich forest is a refreshing sight. It is at its most handsome in spring when the snow is melting.

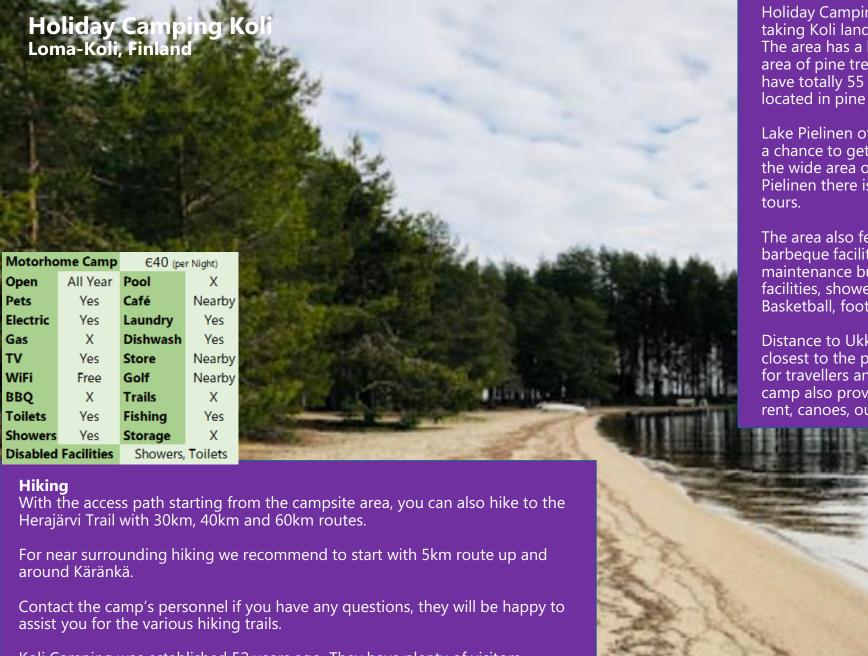
#### **Uhrihalkeama**

An ancient sacrificial site, is a story telling place protected by the Antiquities Act. There is a crack in middle of the rock that has been filled with coins thrown there over the course of the last century. Uhrihalkema is connected with Annikki's story, often told at the site, where the girl sacrifices riches to the crack's earth spirit in order to regain her fortune.

#### **Pirunkirkko**

Devil's Church is a 33-metre-long Z-shaped boulder cave to which several mystical stories are connected. Pirunkirkko is located along Rantatie Road, 12 km south of Koli. There is a path with many steps from the parking area (located by the road) to the cave.

**Nights 14/15** 



Holiday Camping Koli is located amidst the breathtaking Koli landscape close to the Koli National Park. The area has a long, shallow sandy beach and a wide area of pine tree forest for camping. Electrified plugs we have totally 55 for the travellers with cars, all of them located in pine tree forest by the Lake Pielinen.

Lake Pielinen offers excellent fishing opportunities and a chance to get into the beautiful islands belonging to the wide area of the Koli National Park. At the lake Pielinen there is a ferry company offering sightseeing tours.

The area also features of kiosk as well as fireplace and barbeque facilities. Customers have access to the maintenance building with cooking and laundry facilities, showers, toilets and free access Wi-Fi. Basketball, football, and trampoline.

Distance to Ukko-Koli is 8km. The camping site is closest to the peaks of Ukko-Koli, the favourite scenery for travellers and artists for more than a century. The camp also provide event services like fairs, boats for rent, canoes, outboard motors, etc.

Koli Camping was established 52 years ago. They have plenty of visitors coming again and again. They love the beautiful campsite for relaxation, tranquillity, beach life and exploring the National Park.

# Lappeenranta Finland



#### **About**

Lappeenranta dates back to 1649 on the headland by the Fortress in Linnoitusniemi. Lappeenranta is the closest European city to St. Petersburg, and it is the city with the second-largest number of visitors in Finland.

The largest lake in Finland starts at the Lappeenranta Harbour. You can admire Lake Saimaa from the deck of the legendary tarred steamboat Prinsessa Armaada berthed at the Harbour. Several cruises to the archipelago and the Saimaa Canal depart from the harbour.

You can also go to the top of the fortification to watch the ships gliding into the harbour. At the Fortress, you can enjoy restaurants and the delicacies served at the idyllic Majurska House.

The cobblestones on Kristiinankatu Street take you to the museums.

For over a decade, the biggest sandcastle in Finland have been built at the end of Linnoitusniemi Cape. The Sandcastle area also features rides and other activities for the whole family. You can also rent bicycles, canoes or SUP boards there.

Lappeenranta has some of the best quick snacks in Finland. You can taste the hearty traditional meat pies, served for more than 40 years, at the Market or Harbour Square.

#### **Attraction**

#### **Atreenalin Adventure Park**

The adventure park is located in the Rauha area of Lappeenranta, next to Holiday Club Saimaa, 6km from the railway station of Imatra. The drive from the city centre takes only about 20 minutes. The varied courses offer fun, the most difficult ones even real challenges. The 5 courses of different levels, total of 1.5 km, and have been built between trees, nature friendly in a forest area of 3 hectares. All courses have at least two cable slides, of which the longest one is 230 meters.

#### A Day in the archipelago of the Great Saimaa

There are 14.000 islands in Lake Saimaa. Daily tours available will take you on a visit to the gorgeous lagoonisland, and continue to the beatiful island of Maste, in its almost natural state. In the island there are lots of outdoor activities and a warm cosy atmosphere. The saunas on the island are free of use. These trips also serve you dinner.





### **Nearby Places of Interest**

#### **Myllysaari Family Park**

Immediately east of the City Bay (Kaupunginlahti), Myllysaari is, in fact, a narrow, long point that protrudes into Lake Saimaa. It offers a wide variety of beach services, including a beach with diving platforms, a shallow sandy beach for children, a sledding slide and plenty of green areas. Additionally, you will find beach volley courts, a playground, an exercise and climbing equipment area, a lakeshore café and a public sauna. There is a base for rowers and canoers is located on the eastern edge of the area.

#### **Fishing**

TaigaSaimaa offers many kind of Activities on Lake Saimaa and surroundings nature. They operate on the lakes and in the forests of Lappeenranta and Imatra region. They are experts in fishing, mushrooms, berries, and wild herbs.



### **Helsinki Shopping**

Now that you have come to your last day of your vacation, you may want to relax or do some last minute shopping and as the Metro transportation system takes only 20-minutes to reach the city centre from your campsite, we will give some insight into where to shop in Helsinki.

**Kluuvi Shopping Centre** is spread over three floors, sells clothing and assorted products. It also featrues commercial shops, restaurants and cafes.

**Forum** is one of the best shopping centres in Helsinki. The centre has about 140 shops of renowned fashion brands like Victoria's Secret, Hennes & Mauritz, Monki, BikBok. Marimekko, Pentik and Moomin Shop.

**Stockmann Department store is** the biggest of its kind. Bordering four major streets - its huge floor area holds high-quality branded products.

Hakaniemi Market (Hakaniemen Kauppahalli) is located at Hämeentie and has about 70 shops on 2 floors. On the 1st floor, there are shops selling foodstuffs and groceries, while on the 2nd floor the visitors can shop a variety of creative products and handicrafts.

**Aleksi 13**, the flagship clothing store of this brand opened in the year 1900 in Helsinki in the beautiful building of Lindqvist palace. This brand is well known for its fashion apparels and accessories. They also offer clothes from selected other brands such as Mexx, Esprit, Ois, etc.

**Itis** is a huge shopping complex with around 250 stores, including restaurants and commercial sectors, and is ideally located near the Itäkeskus metro station.



Yes

Yes

Yes

Yes

Nearby

Χ

BBQ

**Toilets** 

**Showers** 

Χ

Yes

Yes

Disabled Facilities

Trails

**Fishing** 

Storage

Showers, Toilets



**Winter World** 

amazing ice sculptures, tables and even an ice bar sculptured by the

Kurtakko brothers from Lapland. This is Winter no matter what time

of the year, and you will love every minute of it.

#### **Malaysia Registered Office**

**GVC Management** 

Co. No 003206286-T

1-23-5 Menara Bangkok Bank, Berjaya Central Park, Jalan Ampang, 50450 Kuala Lumpur, Malaysia **UK Registered Office** 

**Global Vacation Club Ltd** 

Co. No 12346367

7 Bell Yard, The Strand, London WC2A 2JR, England, United Kingdom



www.gvcpoints.com